



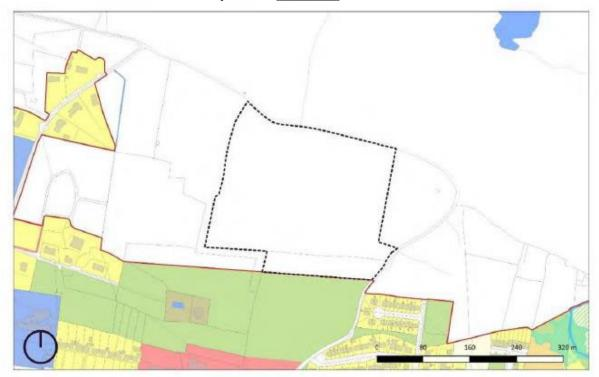
Particulars of Draft Direction June 2022

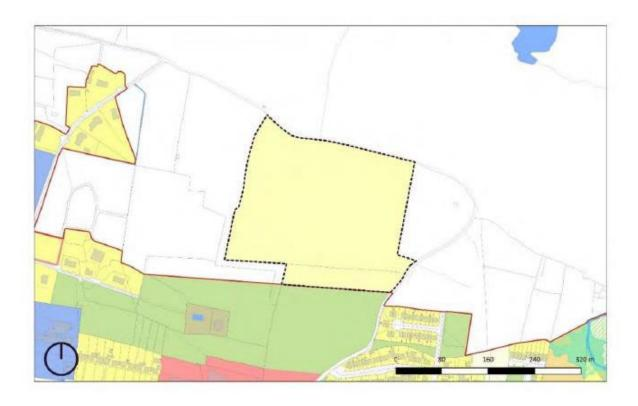
Clifden Land Use Zoning Objectives i Clifden SGT LUZ 6.1-i.e. the subject land <u>reverts to</u> Agriculture from Residential Phase 2.



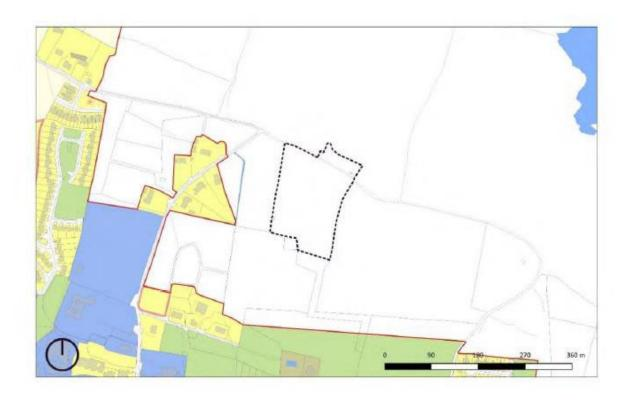


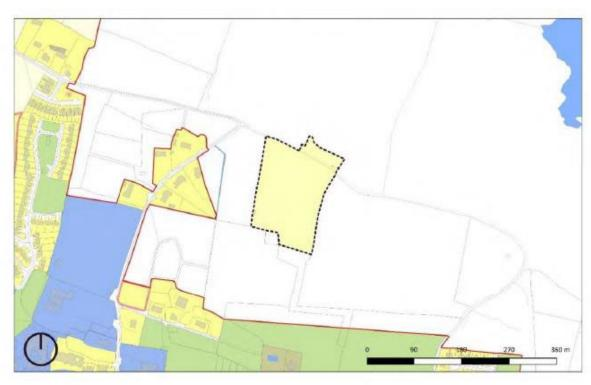
ii Clifden SGT LUZ 6.4b – i.e. the subject land <u>reverts to</u> unzoned from Residential Phase 2.





iii Clifden SGT LUZ 6.5 - i.e. the subject land <u>reverts to</u> unzoned from Residential Phase 2.





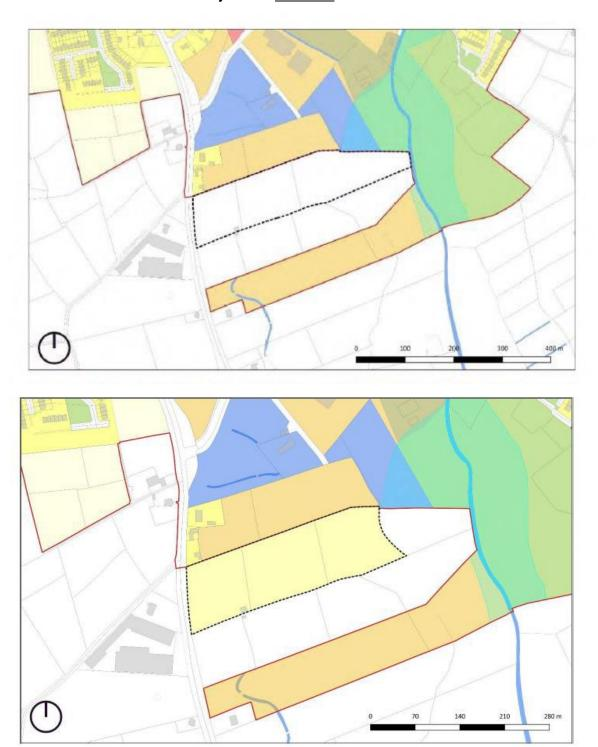
Clifden - Aerial photograph detailing three amendments in Red

Headford land use zoning objectives iv Headford SGT LUZ 7.2 - i.e. the subject land <u>reverts to</u> Open Space/Recreation and Amenity from Residential Phase 2.

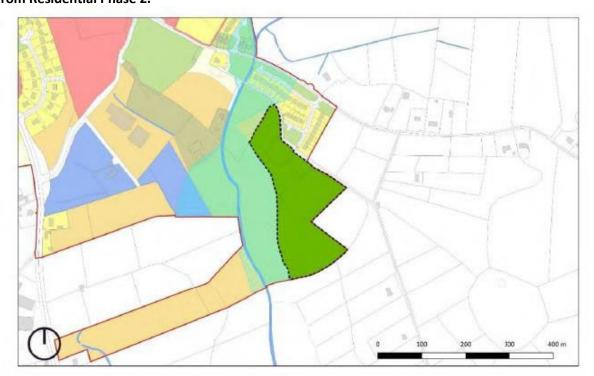


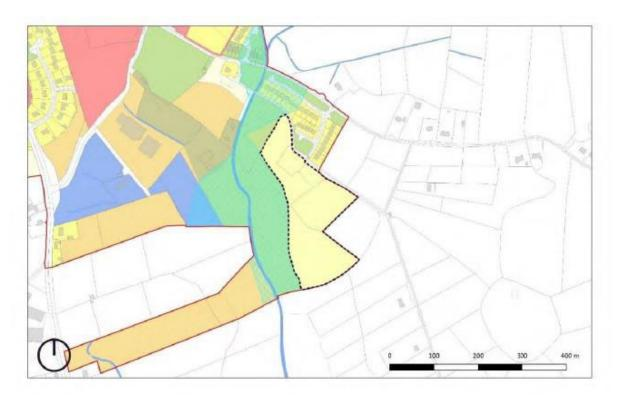


v Headford SGT LUZ 7.4- i.e. the subject land <u>reverts to</u> unzoned from Residential Phase 2.

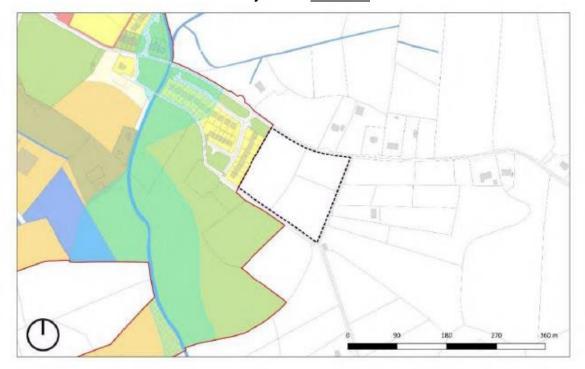


vi. Headford SGT LUZ 7.7- i.e. the subject land <u>reverts to</u> Open Space/Recreation and Amenity from Residential Phase 2.

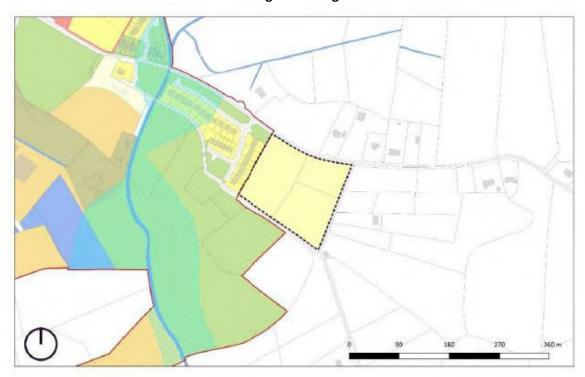




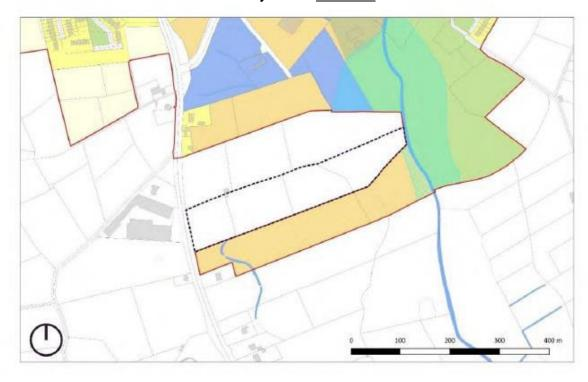
vii. Headford SGT LUZ 7.8 - i.e. the subject land <u>reverts to</u> unzoned from Residential Phase 2.

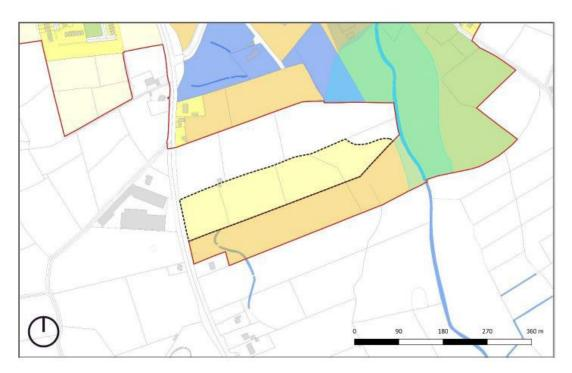


Amendment No SGT LUZ Headford 7.8 – Change of zoning from Unzoned to Residential Phase 2

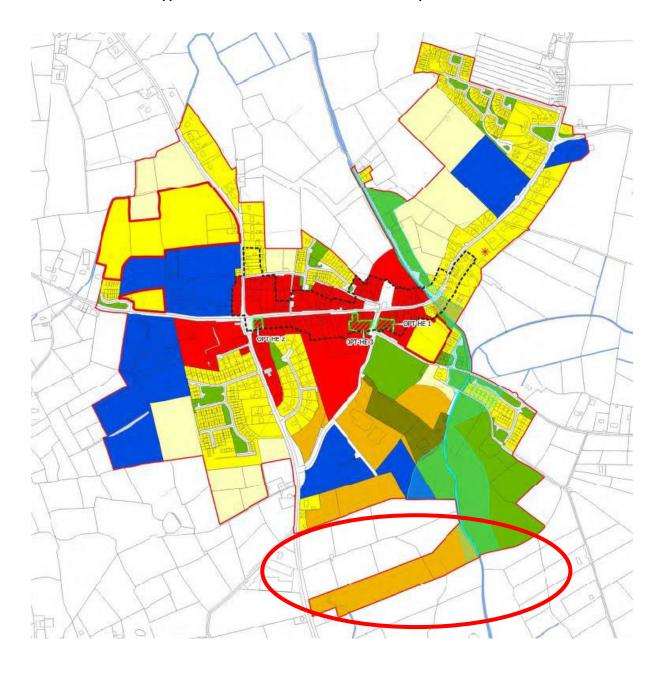


viii. Headford SGT LUZ 7.10-- i.e. the subject land <u>reverts to</u> unzoned from Residential Phase 2.

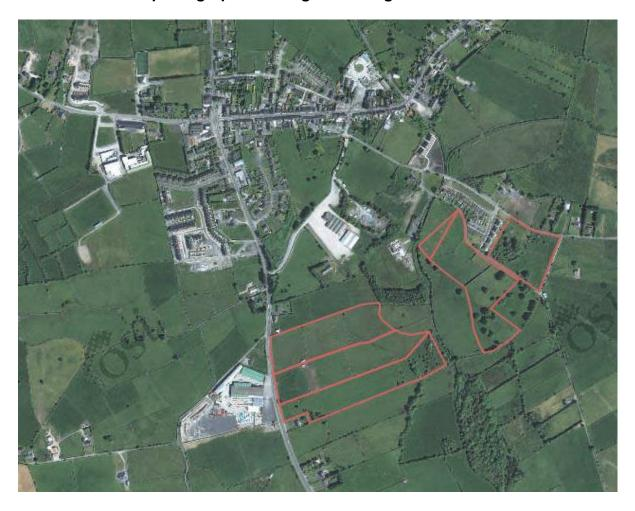




Delete the Business and Enterprise zoning objective on lands south of Headford, on the eastern side of the N84 road to Galway. (Business and Enterprise Zoning highlighted in Red as per Recommendation 11 (i) of the OPR submission to the Draft Plan)

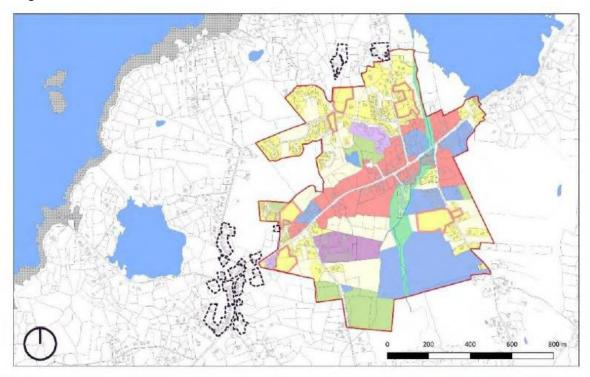


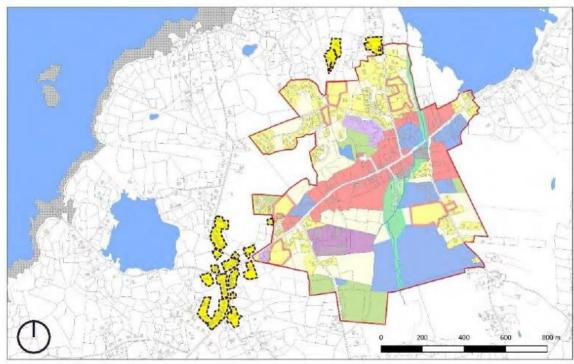
Headford - Aerial photograph detailing six zoning amendments in Red



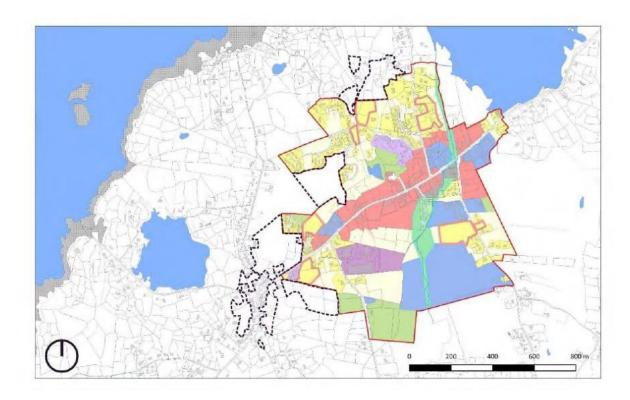
An Cheathrú Rua land use zoning objectives

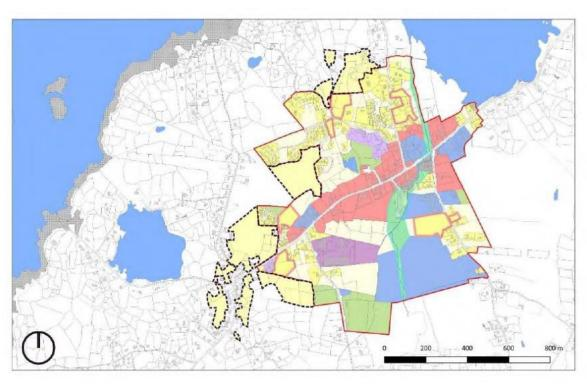
ix An Cheathru Rua SGV LUZ 11.la - i.e. the subject land <u>reverts to</u> unzoned from Residential Existing.





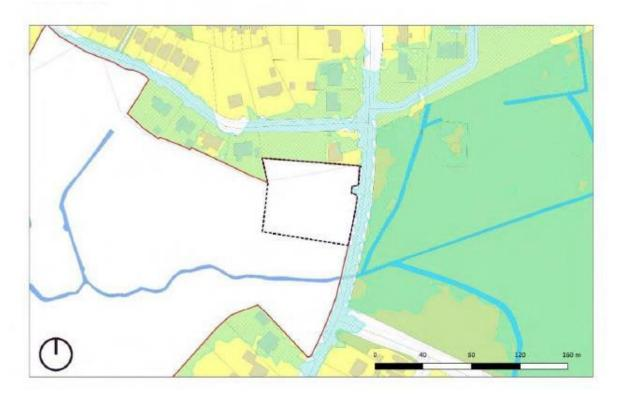
x. An Cheathru Rua SGV LUZ 11.lb - i.e. the subject land <u>reverts to</u> unzoned from Residential Phase 2.

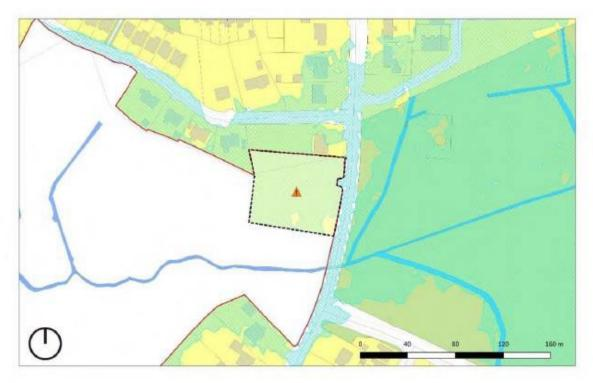




An Cheathrú Rua - Aerial photograph detailing zoning amendments in Red

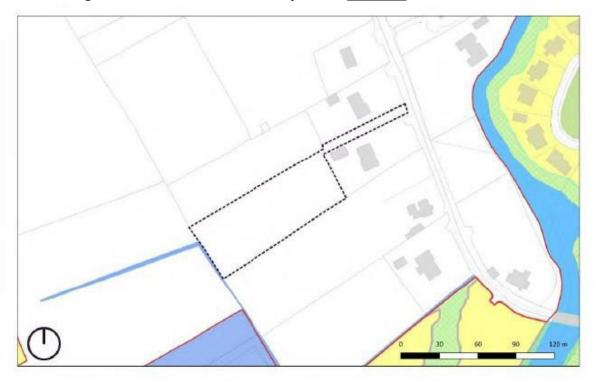
Oranmore land use zoning objectives
xi. Oranmore MASP LUZ 3.5 - i.e. the subject land reverts to unzoned from Residential Phase 2

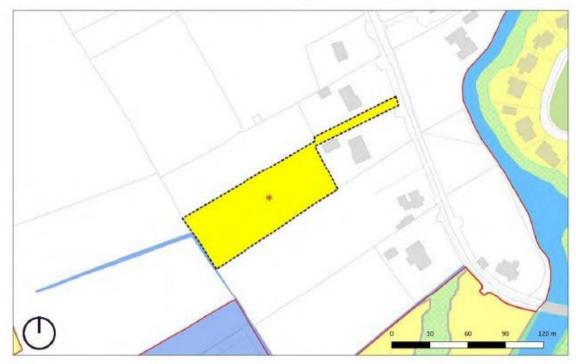




Oranmore - Aerial photograph detailing zoning amendment outlined in Red

Oughterard land use zoning objectives
xii. Oughterard SGT LUZ 9.4 - i.e. the subject land reverts to unzoned from Residential Infill.

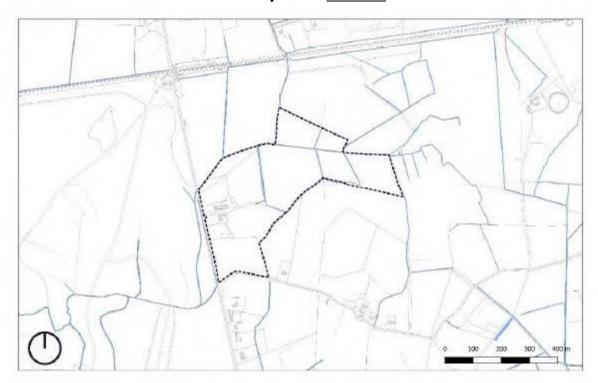




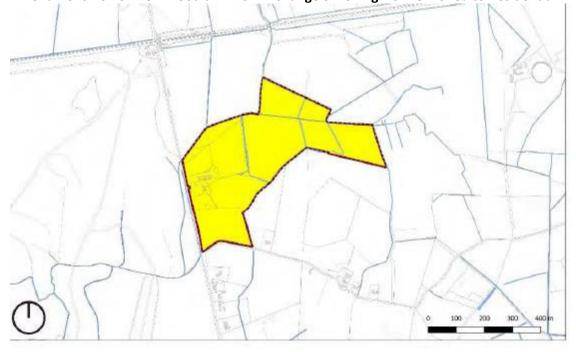
Oughterard - Aerial photograph detailing zoning amendment outlined in Red

Woodlawn land use zoning objectives

xiii. Woodlawn RSA LUZ 20.1- i.e. the subject land <u>reverts to</u> unzoned from Residential Phase 1.

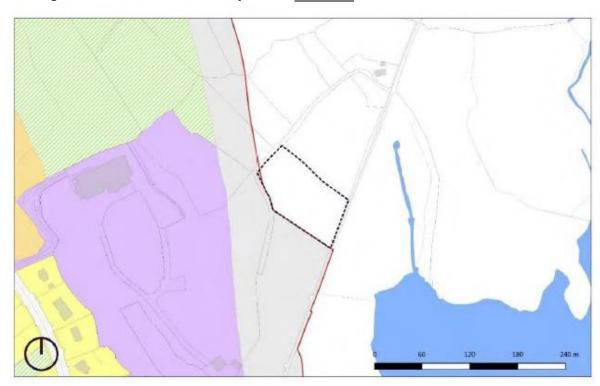


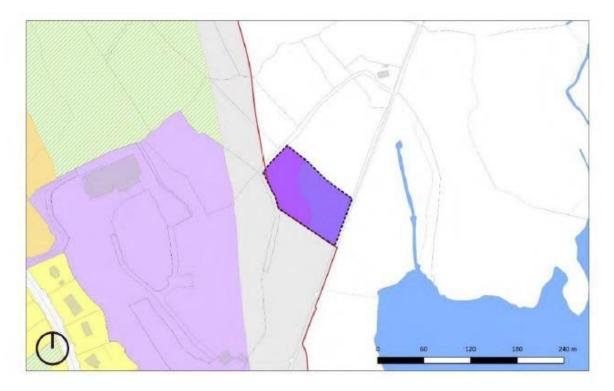
Amendment No RSA LUZ Woodlawn 20.1 – Change of zoning from Unzoned to Residential Phase 1



Woodlawn - Aerial photograph detailing zoning amendment outlined in Red

Maigh Cuilinn land use zoning objectives xiv. Maigh Cuilinn SGT 8.4 - i.e. the subject land <u>reverts to</u> unzoned from Tourism.





Maigh Cuilinn - Aerial photograph detailing zoning amendment outlined in Red

- c. Delete policy WW9 and reference to the minimum 100 metre separation distance for all new wastewater treatment plants in An Cheathru Rua.
- d. Delete the amended and additional provisions inserted under:
 - i. MA 7.8 to amend text in Section 7.5.10 (Sludge Management);
 - ii. MA 7.9 to amend Policy Objective WWI Enhancement of Wastewater Supply Infrastructure; and
 - iii. MA 7.10 to amend Policy Objective WW 2 Delivery of Wastewater Infrastructure.